Moore Park to Downtown Klamath Falls Corridor Plan

Open House #1 October 21, 2015





Agenda

 > Project Background
 > Existing Conditions
 > Preliminary Design Options

> Worksession





Purpose of Today's Meeting

> We Want Your Ideas and Opinions!



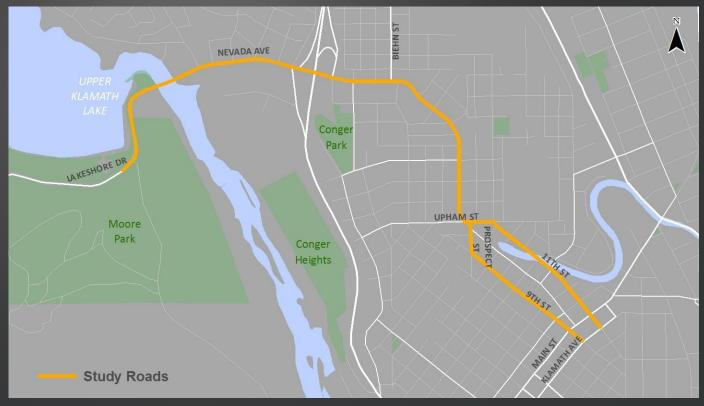




What is This Project?

Concept Plan

Connect Downtown – Moore Park





Project Objectives

Increase comfort of biking, walking, and driving for a wide range of people

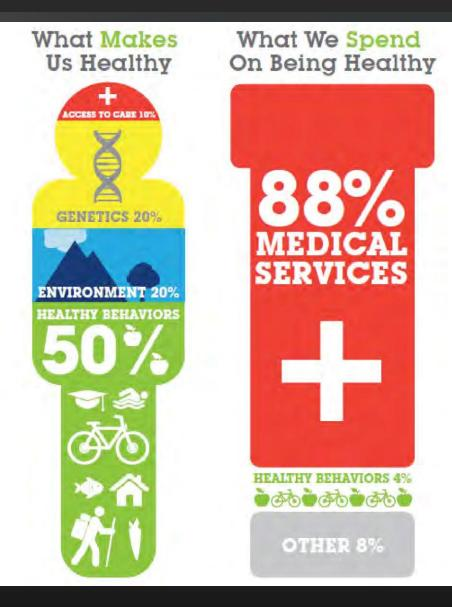
> Increase physical activity> Economic benefit



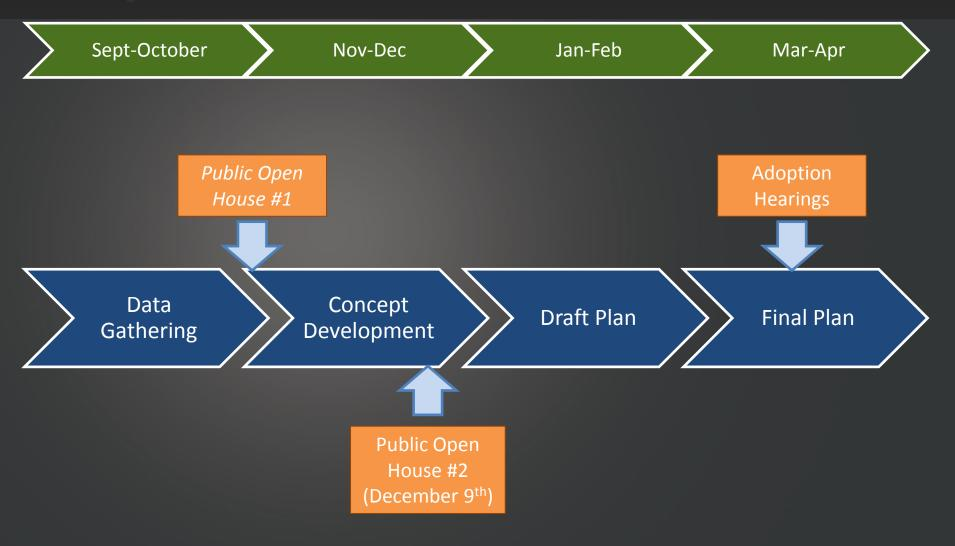


Why This Route?

- Healthy Klamath Project
 - Lower cost of health care
 - Better health outcomes
 - Walkability/bikeability is low
- Connects Two Popular Areas



Project Schedule

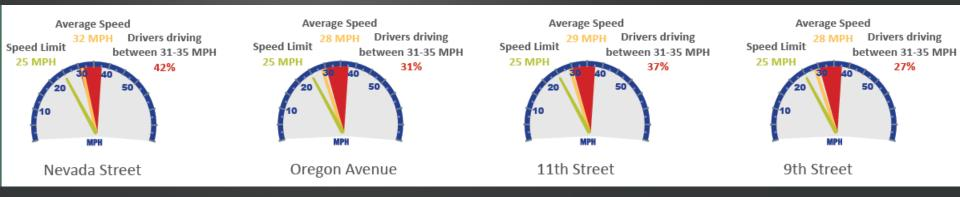




Existing Conditions

Mix of Residential, Commercial, and Open Space

- Limited Bike Lanes
- Sidewalks in Most Areas
- On-Street Parking in Some Locations





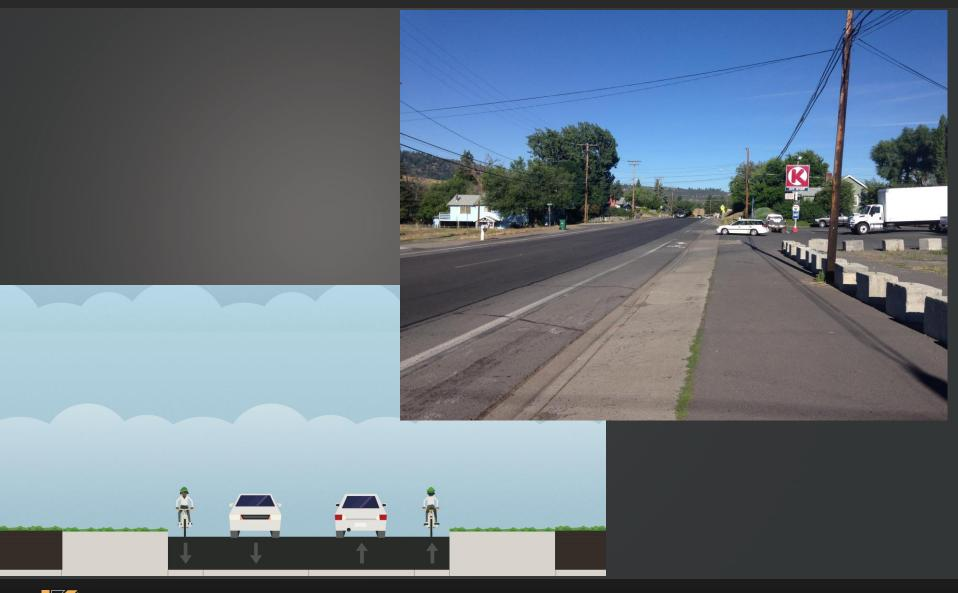
POSSIBLE DESIGN OPTIONS



Types of Bike Treatments

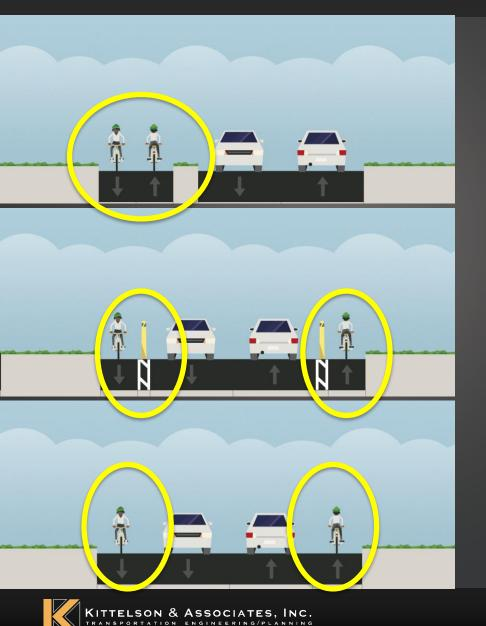


Nevada Street - Today





Nevada Street - Alternatives



Option 1

Option 2

Option 3

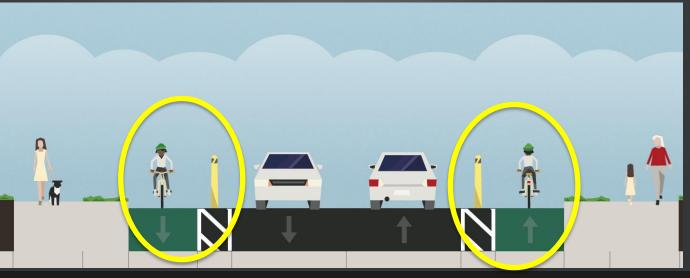
Oregon Avenue - Today



Oregon Avenue - Alternatives



Option 1



Option 2

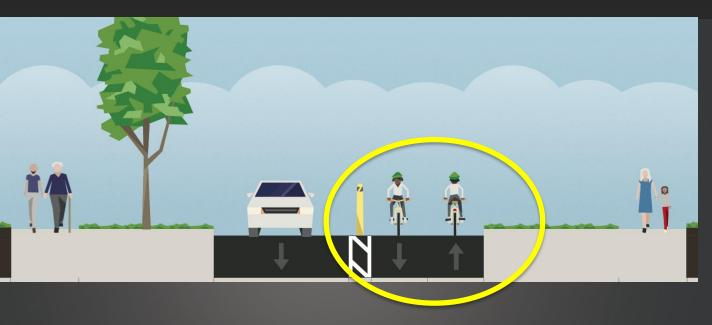


9th and 11th Streets - Today

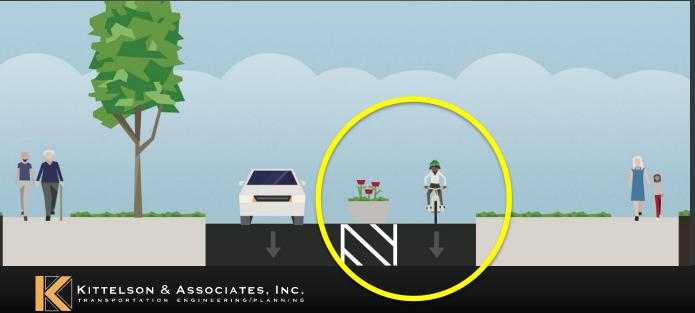




9th and 11th Streets - Alternatives



Option 1



Option 2

Worksession

> What do you think of the design options?

- > Ideas for new options?
- > Would increased congestion during peak 30 minutes be acceptable on 9th or 11th Streets?
- Is the loss of parking on Oregon Avenue acceptable?
 Is the loss of parking on Oregon Avenue
 Alternatives - Nevada Street



